Index to buildings by zone

Red Zone

- R1 Law Building
- R2 Frankland Building
- R3 Hills Building
- R4 Aston Webb A Block, Earth Sciences
- R5 Aston Webb B Block
- R6 Aston Webb Great Hall
- R7 Aston Webb C Block
- R8 Physics West
- R9 Nuffield
- R10 Physics East
- R11 Medical Physics
- R12 Bramall Music Building
- R13 Poynting Building
- R14 Barber Institute of Fine Arts
- R15 Watson Building
- R16 Arts Building
- R17 Ashley Building
- R18 Strathcona Building
- R19 Education Building
- R20 J G Smith Building
- R21 Muirhead Tower
- R22 Main Library
- R23 University Centre
- R24 Staff House
- R25 Munrow Sports Centre
- R26 Geography
- R27 Biosciences Building
- R28 Learning Centre and Primary Care

Blue Zone

- **B1** Medical School
- **B2** Institute of Biomedical Research including IBR West
- **B3** Wellcome Clinical Research Facility (1st floor)
- **B4** Robert Aitken Institute for Clinical Research
- **B5** CRUK Institute for Cancer Studies and Denis Howell Building
- **B6** Research Park
- B7 90 Vincent Drive
- **B8** Henry Wellcome Building for Biomolecular NMR Spectroscopy
- **B9** Medical Practice and Dental Centre

Orange Zone

- O1 The Guild of Students
- O2 St Francis Hall
- **O3** University House
- **O4** Elm House

Green Zone

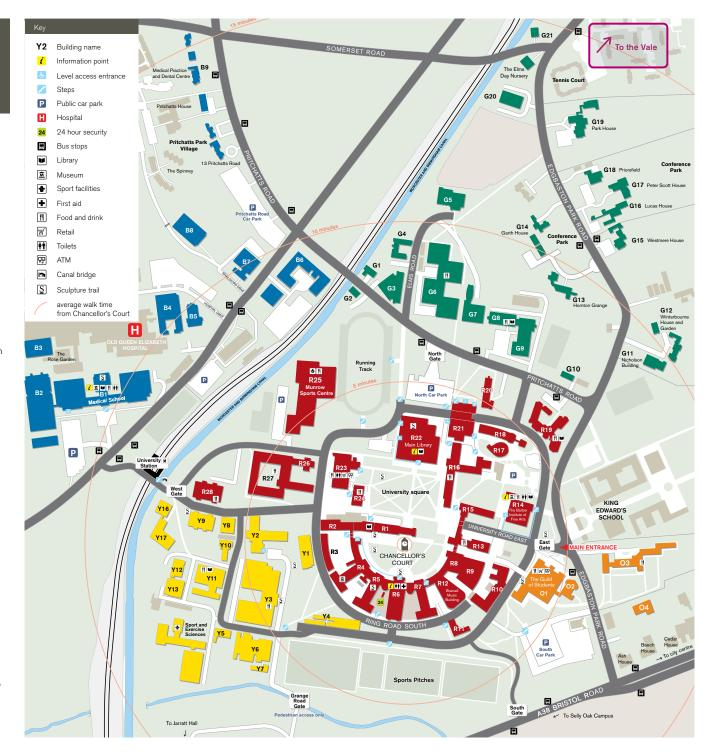
- G1 32 Pritchatts Road
- G2 31 Pritchatts Road
- G3 European Research Institute
- G4 3 Elms Road
- **G5** Computer Centre
- G6 Metallurgy and Materials
- G7 IRC Net Shape Laboratory
- **G8** Gisbert Kapp Building
- **G9** 52 Pritchatts Road
- G10 54 Pritchatts Road
- G11 Nicholson Building
- G12 Winterbourne House and Garden
- G15 Westmere
- G18 Priorsfield
- G19 Park House
- G20 Elms Plant
- G21 Park Grange
- **G22** Elms Dav Nurserv

Green Zone Conference Park

- G13 Hornton Grange
- G14 Garth House
- G16 Lucas House
- G17 Peter Scott House

Yellow Zone

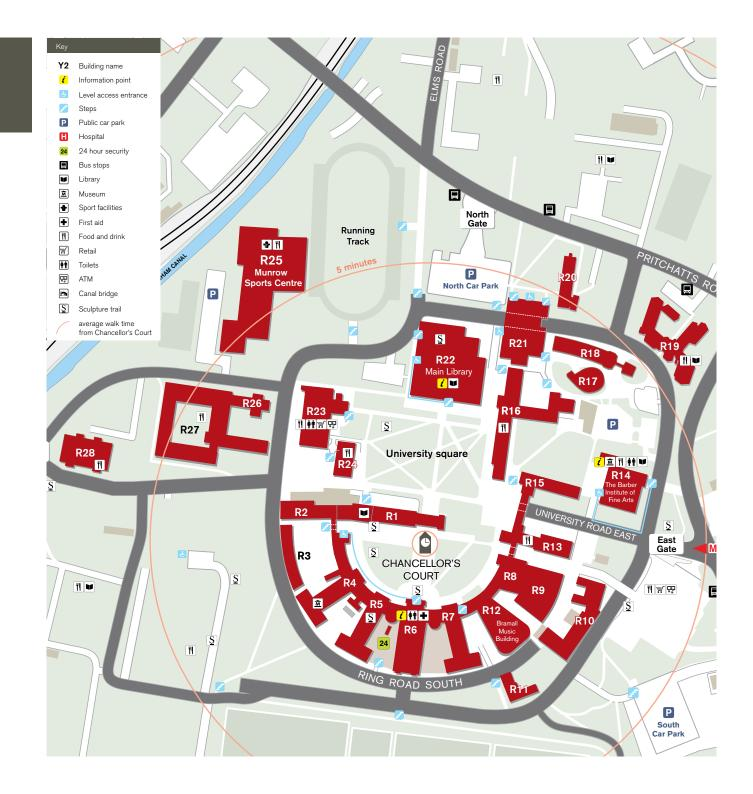
- Y1 Old Gymnasium
- Y2 Haworth Building
- Y3 Mechanical and Civil Engineering Building
- Y4 Terrace Huts
- Y5 Estates West
- Y6 Maintenance Building
- Y7 Grounds and Gardens
- Y8 Chemistry West
- Y9 Computer Science
- Y10 Alta Bioscience
- Y11 Chemical Engineering
- Y12 Biochemical Engineering
- Y13 Chemical Engineering Workshop
- Y14 Sport and Exercise Sciences
- Y15 Civil Engineering Laboratories
- Y16 Occupational Health
- Y17 Public Health



Index to buildings by zone

Red Zone

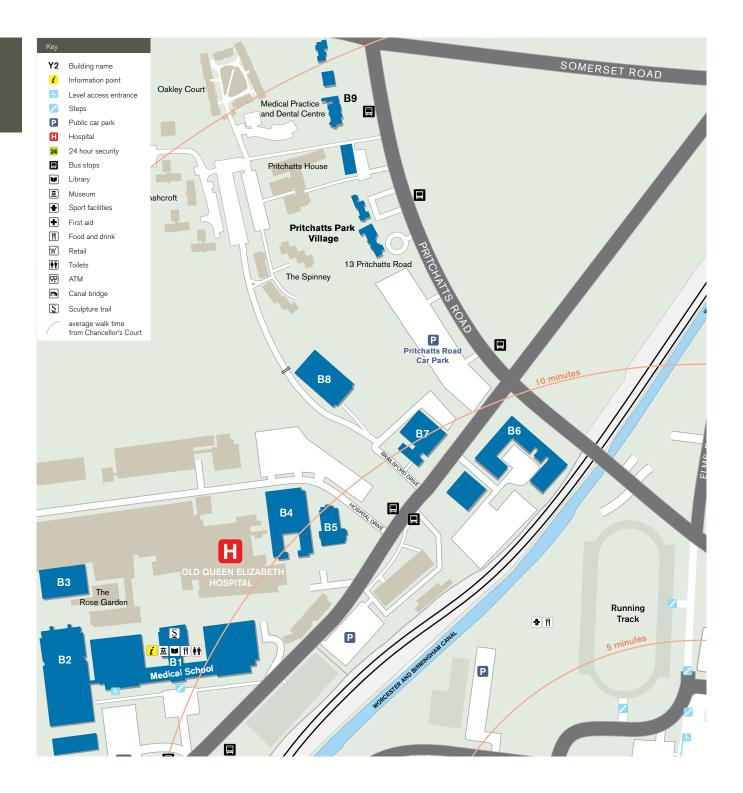
- R1 Law Building
- R2 Frankland Building
- **R3** Hills Building
- **R4** Aston Webb A Block, Earth Sciences
- **R5** Aston Webb B Block
- R6 Aston Webb Great Hall
- R7 Aston Webb C Block
- **R8** Physics West
- **R9** Nuffield
- R10 Physics East
- R11 Medical Physics
- R12 Bramall Music Building
- R13 Poynting Building
- R14 Barber Institute of Fine Arts
- R15 Watson Building
- R16 Arts Building
- R17 Ashley Building
- R18 Strathcona Building
- R19 Education Building
- R20 J G Smith Building
- **R21** Muirhead Tower
- **R22** Main Library
- R23 University Centre
- **R24** Staff House
- **R25** Munrow Sports Centre
- **R26** Geography
- **R27** Biosciences Building
- R28 Learning Centre and Primary Care



Index to buildings by zone

Blue Zone

- **B1** Medical School
- B2 Institute of Biomedical Research including IBR West
- **B3** Wellcome Clinical Research Facility (1st floor)
- **B4** Robert Aitken Institute for Clinical Research
- **B5** CRUK Institute for Cancer Studies and Denis Howell Building
- **B6** Research Park
- **B7** 90 Vincent Drive
- **B8** Henry Wellcome Building for Biomolecular NMR Spectroscopy
- **B9** Medical Practice and Dental Centre



Index to buildings by zone

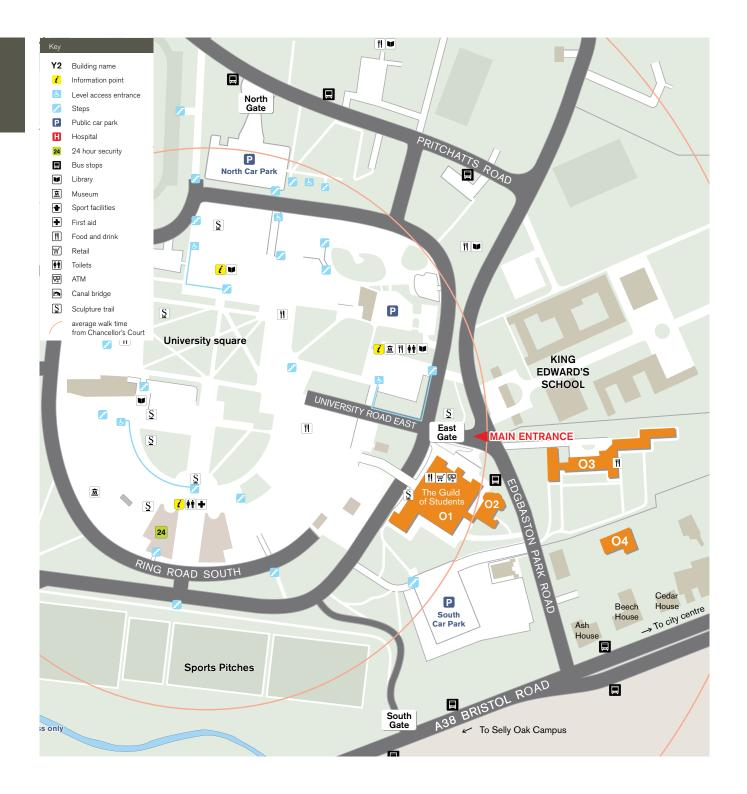
Orange Zone

O1 The Guild of Students

O2 St Francis Hall

O3 University House

O4 Elm House



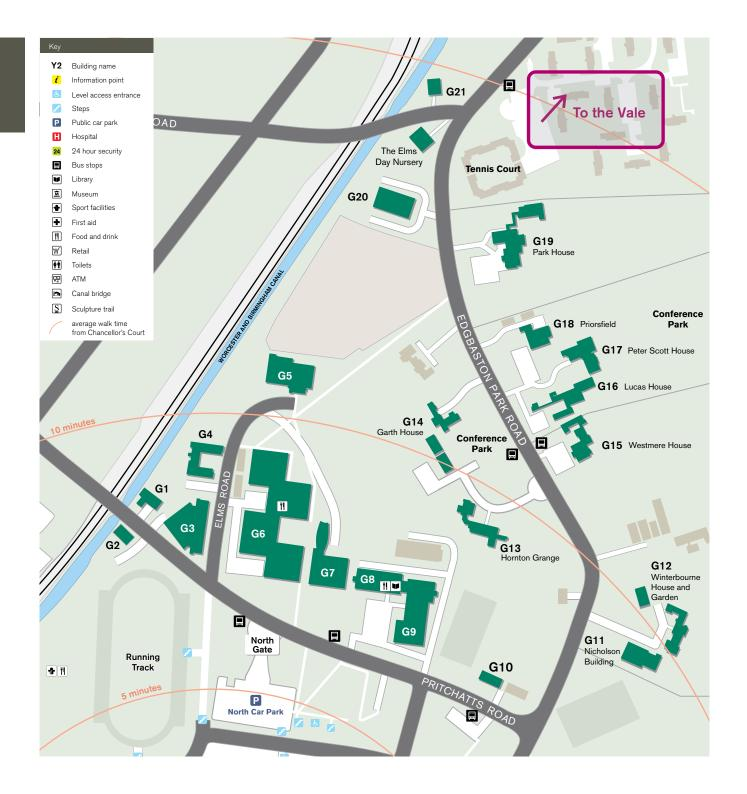
Index to buildings by zone

Green Zone

- G1 32 Pritchatts Road
- G2 31 Pritchatts Road
- **G3** European Research Institute
- G4 3 Elms Road
- **G5** Computer Centre
- G6 Metallurgy and Materials
- G7 IRC Net Shape Laboratory
- **G8** Gisbert Kapp Building
- **G9** 52 Pritchatts Road
- **G10** 54 Pritchatts Road
- **G11** Nicholson Building
- G12 Winterbourne House and Garden
- **G15** Westmere
- G18 Priorsfield
- G19 Park House
- G20 Elms Plant
- **G21** Park Grange
- **G22** Elms Day Nursery

Green Zone Conference Park

- **G13** Hornton Grange
- **G14** Garth House
- **G16** Lucas House
- **G17** Peter Scott House



Index to buildings by zone

Yellow Zone

- **Y1** Old Gymnasium
- Y2 Haworth Building
- Y3 Mechanical and Civil Engineering Building
- Y4 Terrace Huts
- Y5 Estates West
- Y6 Maintenance Building
- Y7 Grounds and Gardens
- Y8 Chemistry West
- **Y9** Computer Science
- Y10 Alta Bioscience
- Y11 Chemical Engineering
- Y12 Biochemical Engineering
- Y13 Chemical Engineering Workshop
- Y14 Sport and Exercise Sciences
- Y15 Civil Engineering Laboratories
- Y16 Occupational Health
- Y17 Public Health

